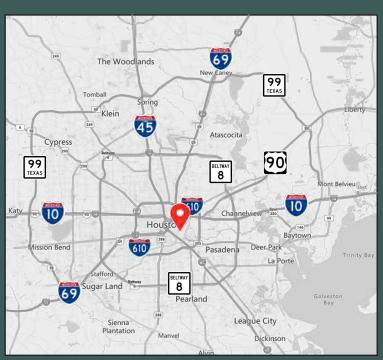






Land for Sale:

±2.05 AC 415 N Saint Charles Street Houston, TX 77003







Property Features

• **PRICE:** Call for pricing

• LOCATION: 415 N Saint Charles St Houston, TX 77003

• **SIZE:** ±2.05 AC

• FRONTAGE:

N Saint Charles St: 353'

Kennedy St: 264'

N Live Oak St: 163'

• **UTILITIES:** City of Houston

• **ZONING:** Unrestricted

• ENCUMBRANCES:

Floodplain: Minimal 500-yr

Pipelines: None

• SCHOOL DISTRICT: Houston ISD

• TOTAL TAX RATE: 2.351889

Population		
2 Mile		5 Miles
84,753		447,166
Average Household Income		
2 Mile		5 Miles
\$85,958		\$100,668
Traffic Counts		
Navigation Blvd		8,240 CPD
N Saint Charles St		661 CPD
		Source: CoStar







Area Profile

Situated in East Downton Houston ("EaDo") making it convenient for residents/visitors to access the heart of the city.

Adjacent to Buffalo Bayou East Master Plan that will create walking/biking trails, parks, ball fields, and entertainment venues.

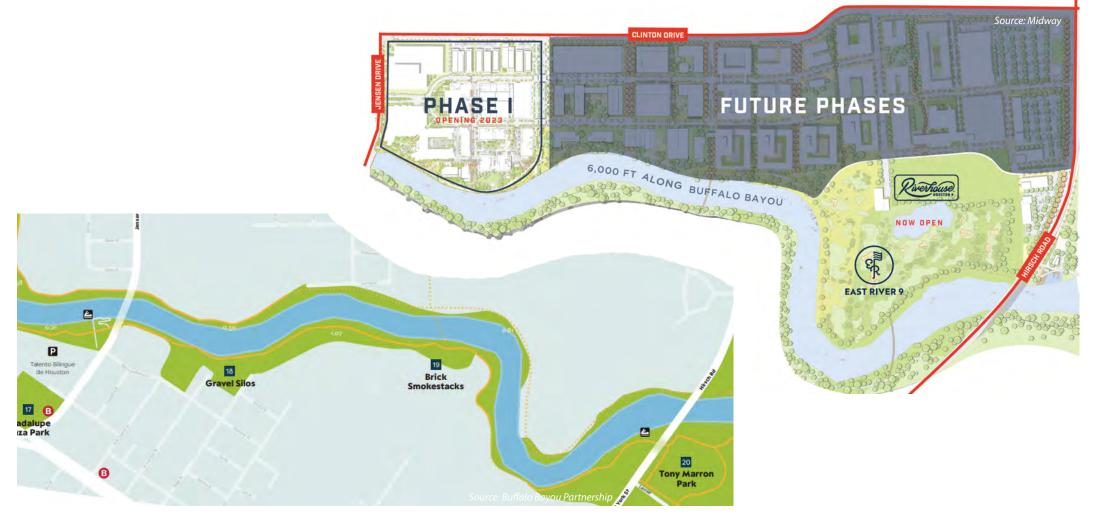
Approximately 500 feet away is The Esplanade at Navigation Blvd, a vibrant park filled with outdoor activities, cultural experiences, and community events.

Less than half a mile from the subject property, The Block is a 42,000 SF mixed-use redevelopment that includes coworking space and two retail/restaurant concepts.

Just a few blocks west of the new mixed-use redevelopment, The Mill, which will include 840,000 SF of multi-family, retail, and office.

Adjacent to Midway's East River, a 150 AC mixed-use development that will integrate a diverse range of housing options, retail, commercial, and recreational spaces.

East River Site Plan



Buffalo Bayou East Hike & Bike Trail







The Mill

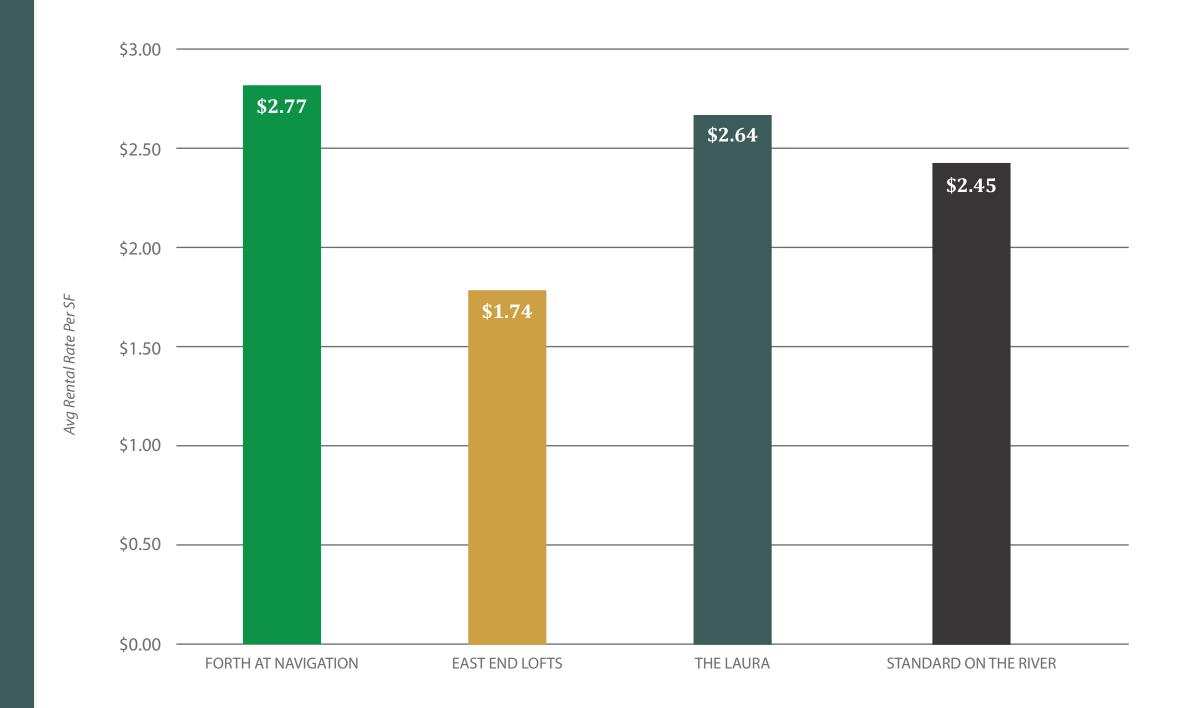
The Esplanade at Navigation Blvd

The Block



Houston East End Rental Market Trends

Average Rental Rates Per SF



The Team



Tommy LeBlanc

Partner
tleblanc@mlbcre.com
(713) 304-4521



John-Michael Kamel

Vice President

jmkamel@mlbcre.com

(713) 818-4007



Blake Steele

Senior Associate
bsteele@mlbcre.com
(832) 628-9788

